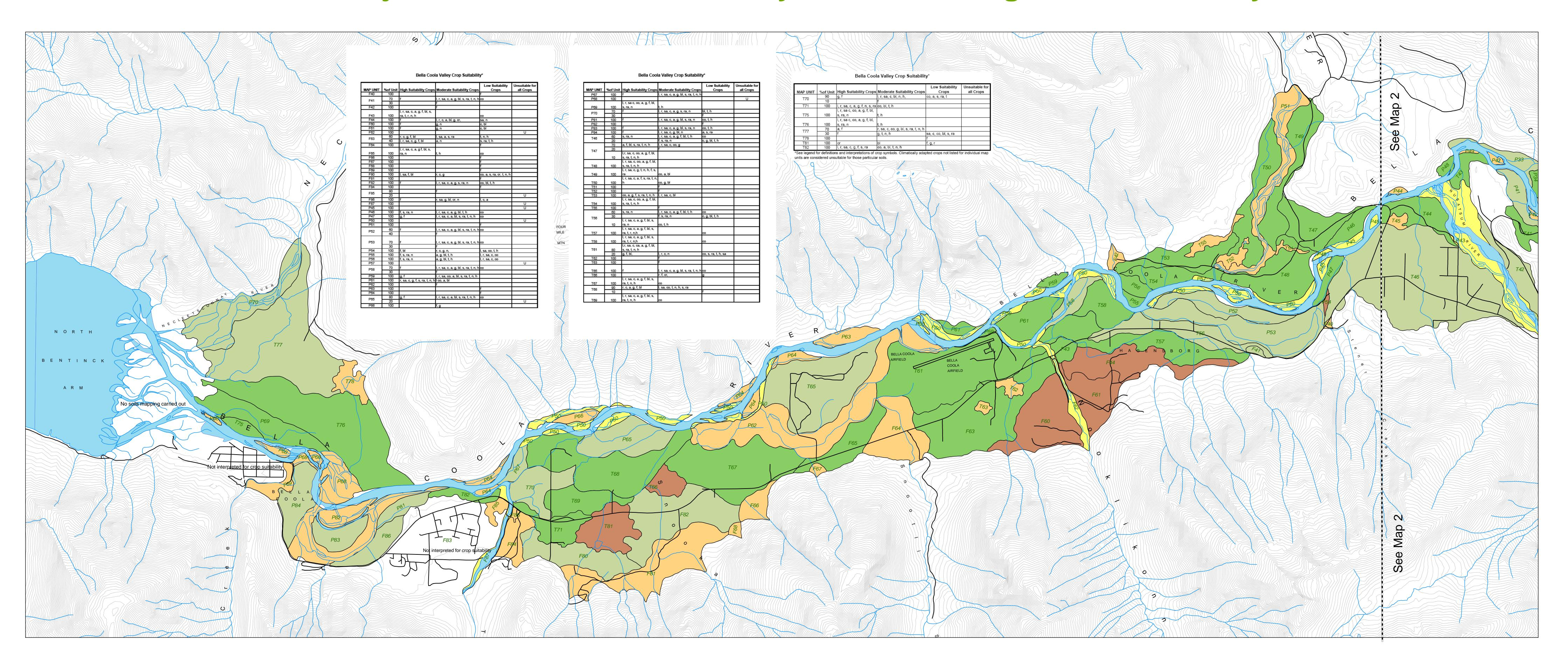
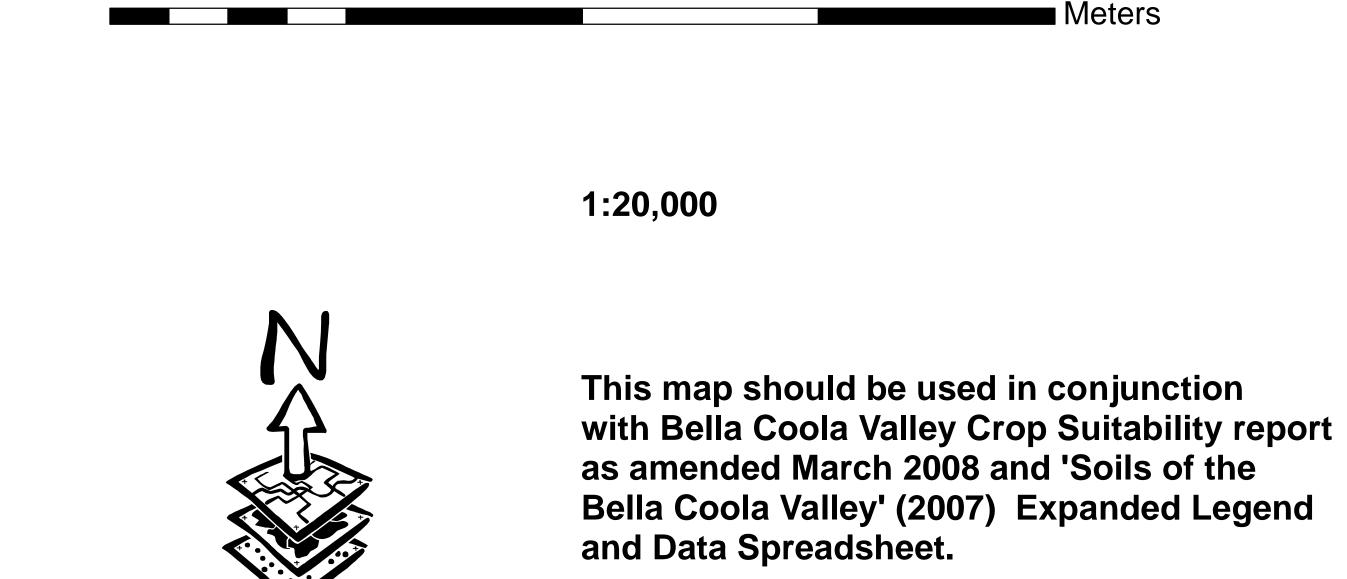
Bella Coola Valley Crop Suitability

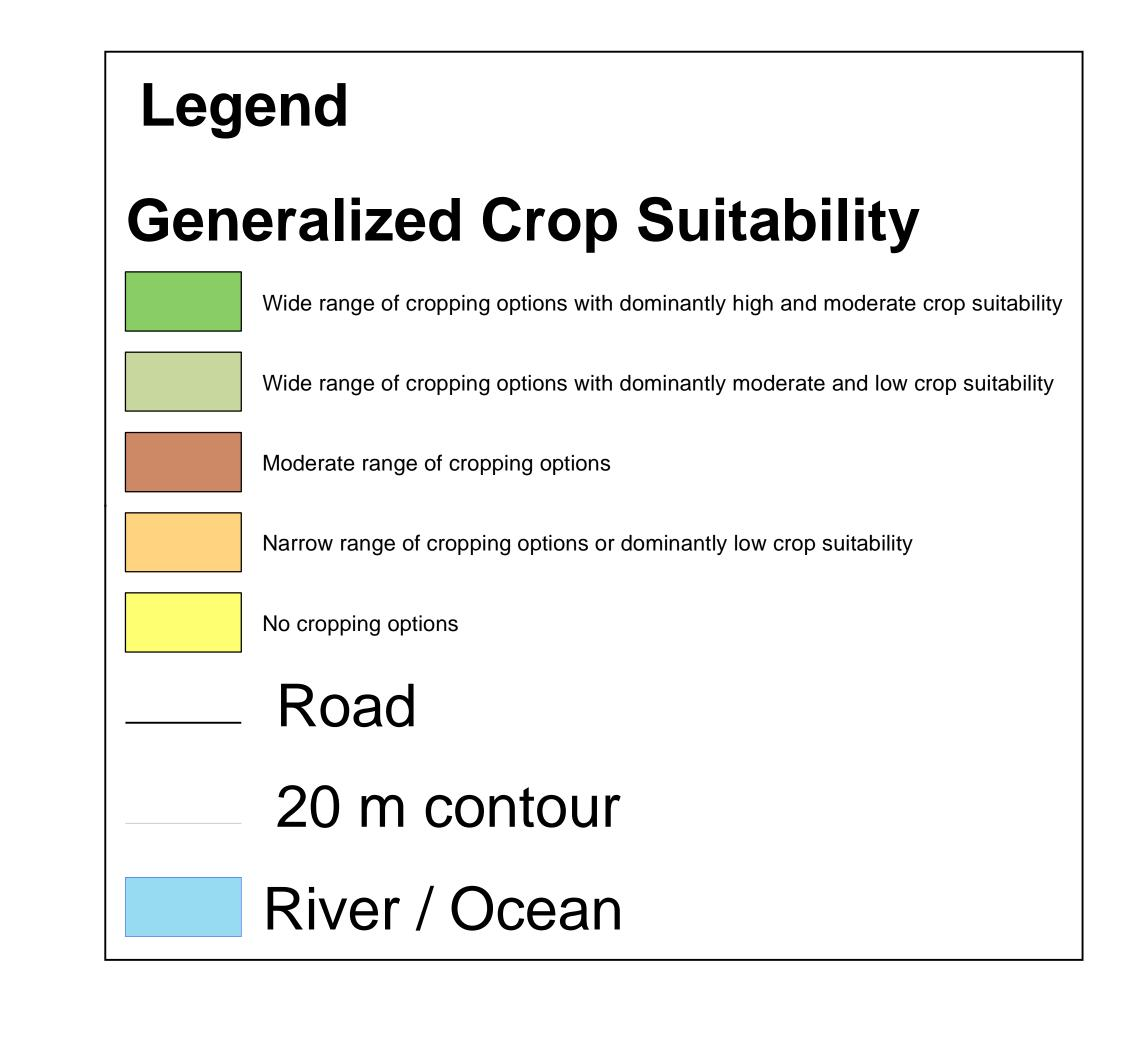
A Project of the Bella Coola Valley Sustainable Agricultural Society





Base Maps: 93D 36 - 40, 45 - 50

Map 1 of 2



Crop Suitability* H High suitability indicates those crops that are well suited to the soils and climate and require few management inputs to achieve an acceptable level of production. Moderate suitability indicates those crops that are moderately well suited to the soils and climate and require some management inputs to achieve an acceptable level of Low suitability indicates those crops that are not well suited to the soils and climate and require a considerable degree of management inputs to achieve an acceptable level of Unsuitable for all crops Climatically Suited Crops** **Annual Legumes** (peas, beans) Root Crops (beets, carrots, parsnips, potatoes, radishes, bulb onions and turnips) Shallow Rooted Annual Vegetables (salad crops, including lettuce, spinach, parsley, celery Cole Crops (broccoli, Brussel sprouts, cabbage, cauliflower, and kale) **Cereal Grains** (barley, fall rye, oats, wheat and winter wheat) Perennial Forage Crops (grass and grass clover) **Blueberries and Currants Strawberries** cr Cranberries ra Raspberries (including blackberries, loganberries and tayberries) Tree Fruits (apples, cherries, plums and pears) n Nursery Stock and Christmas Trees * Crop suitability definitions and interpretations based on and adapted from 'Soil Management Handbook of the Lower Fraser Valley' (Second Edition), BC Ministry of Agriculture, Fisheries and Food, Abbotsford, 1991. (N.B. Crop suitability is not an interpretation of economic feasibility for commercial production.) ** Excluding those crops considered limited to small scale, home or hobby garden production. See Bella Coola Valley Crop Suitability report as amended March 2008.

Project Coordination:
Gary Runka, P.Ag., BCVSAS Foodshed
Subcommittee Chair

Crop Suitability Interpretation by: Gary Runka P.Ag. and Joan Sawicki

Funding provided by: Investment Agriculture Foundation Real Estate Foundation of BC

TRIM base maps permission of:
Central Coast Regional District,
member of Integrated Cadastral Information Society



Map created by :
Hans Granander, RPF
Frontier Resource Management Ltd.