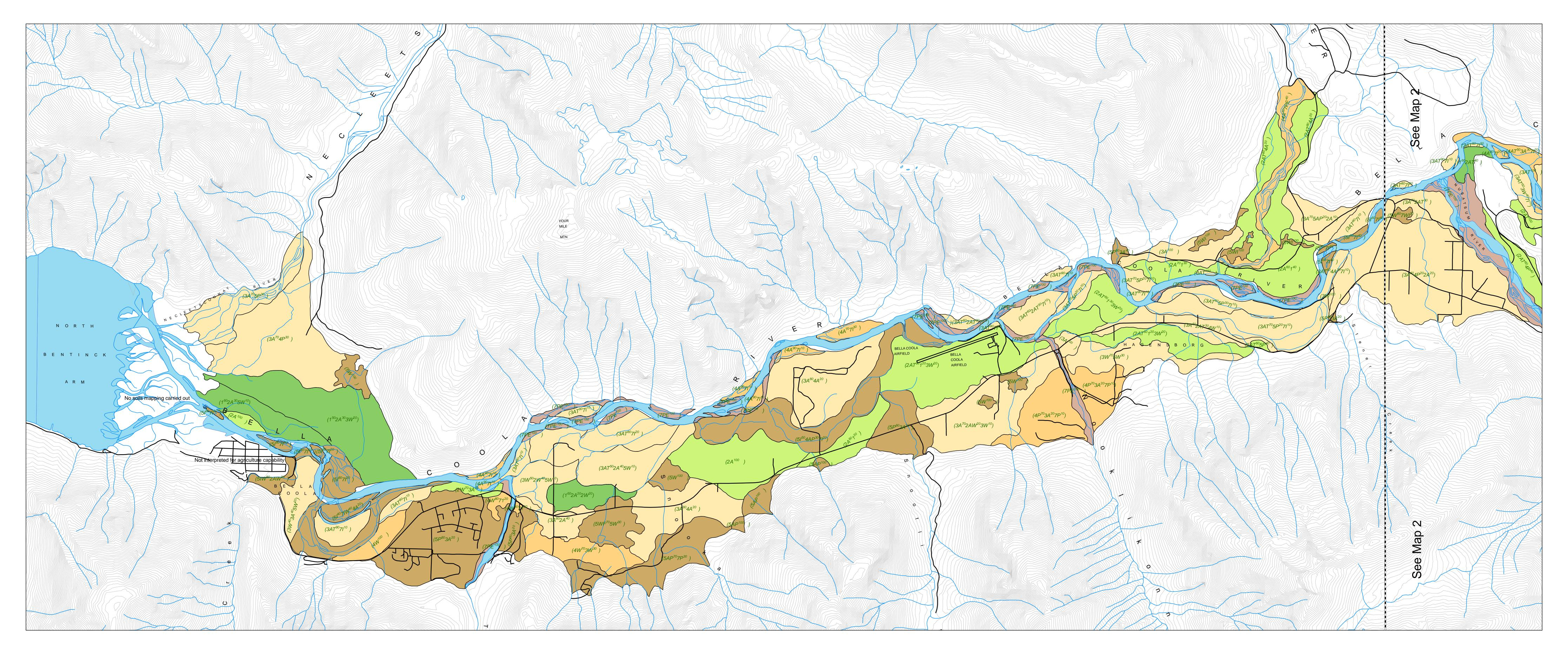
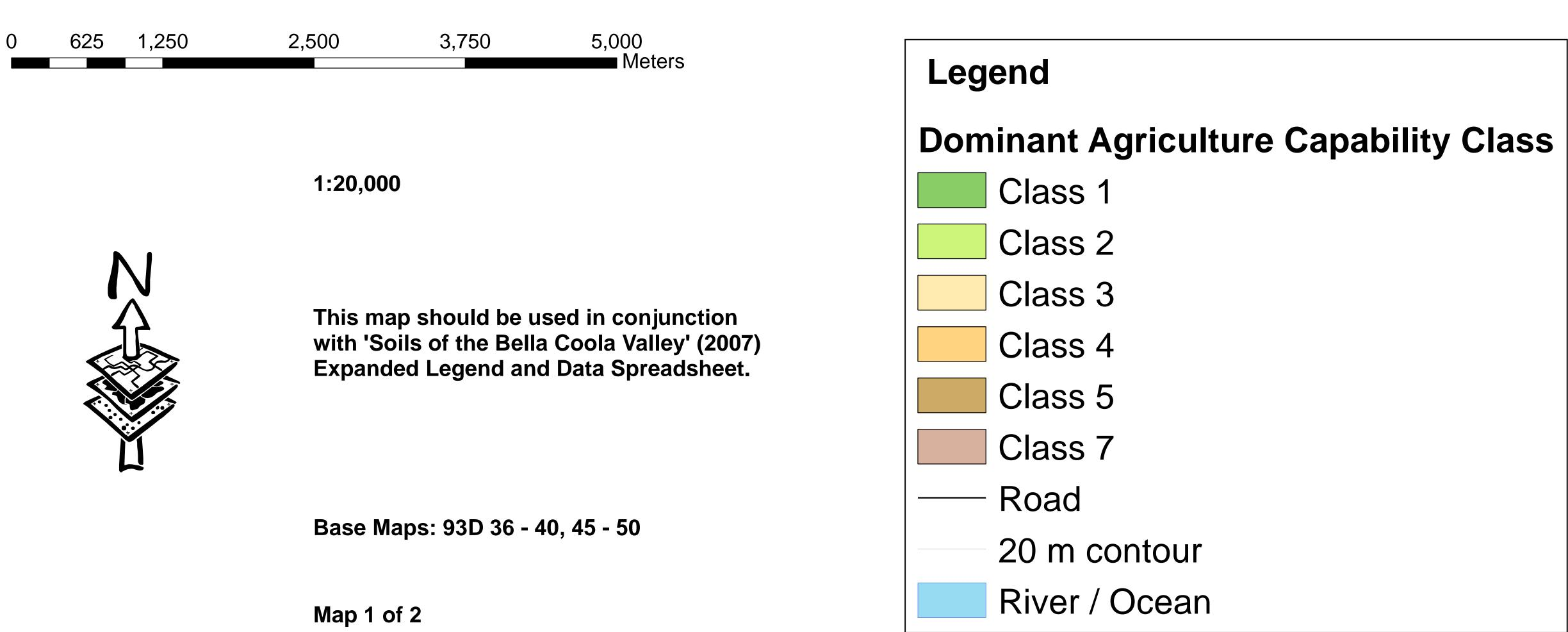
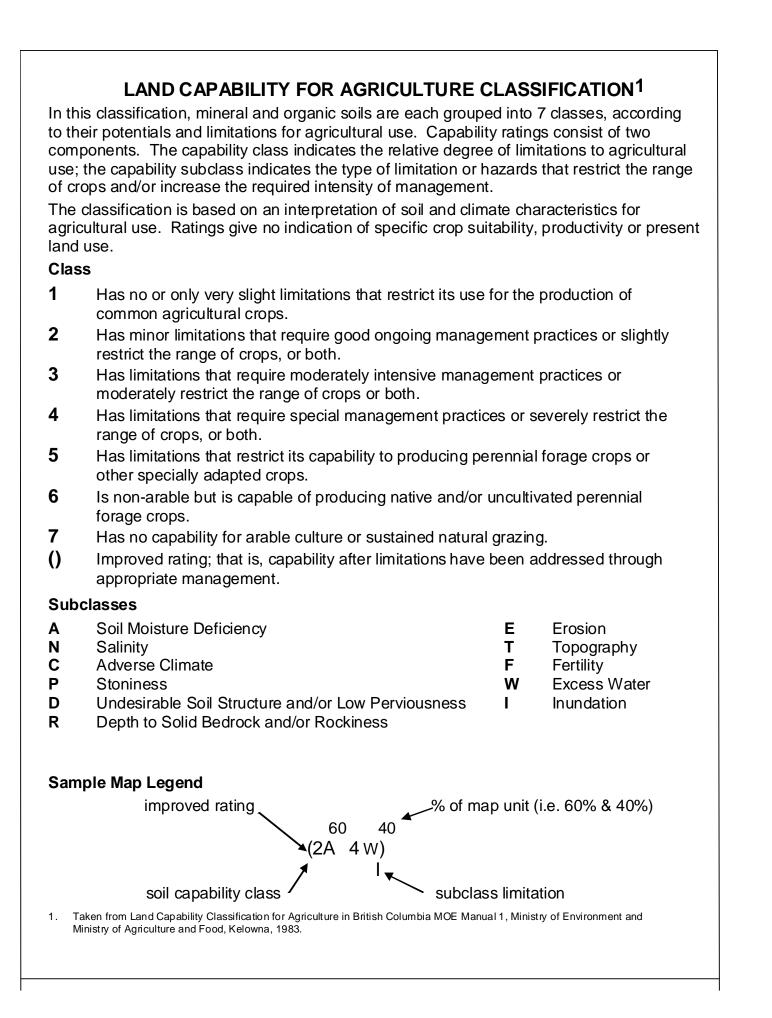
## Bella Coola Valley Land Capability for Agriculture

## A Project of the Bella Coola Valley Sustainable Agricultural Society







Project Coordination:
Gary Runka, P.Ag., BCVSAS Foodshed
Subcommittee Chair

Land Capability for Agriculture Rating by: Terence Lewis, Ph.D., P.Ag., P.Geo.

Funding provided by: Investment Agriculture Foundation Real Estate Foundation of BC

TRIM base maps permission of:
Central Coast Regional District,
member of Integrated Cadastral Information Society



Map created by :
Hans Granander, RPF
Frontier Resource Management Ltd.