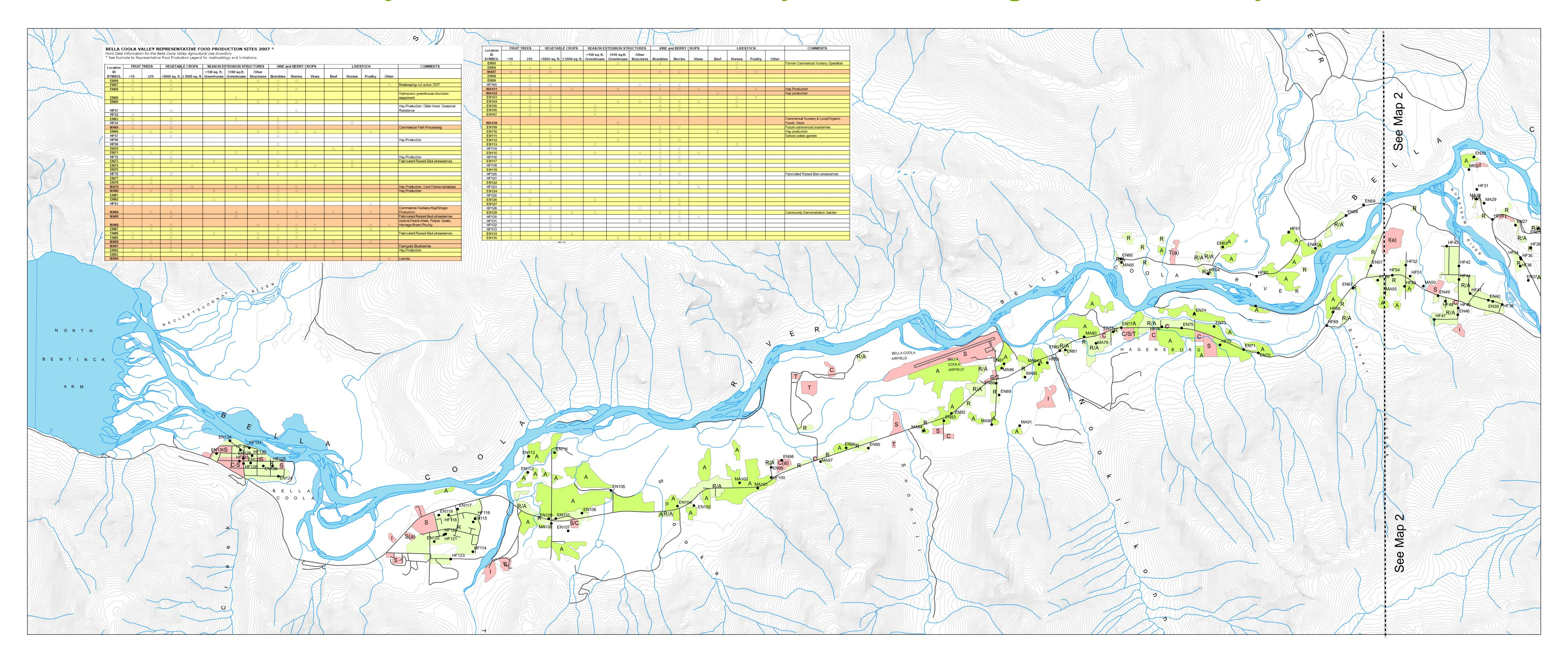
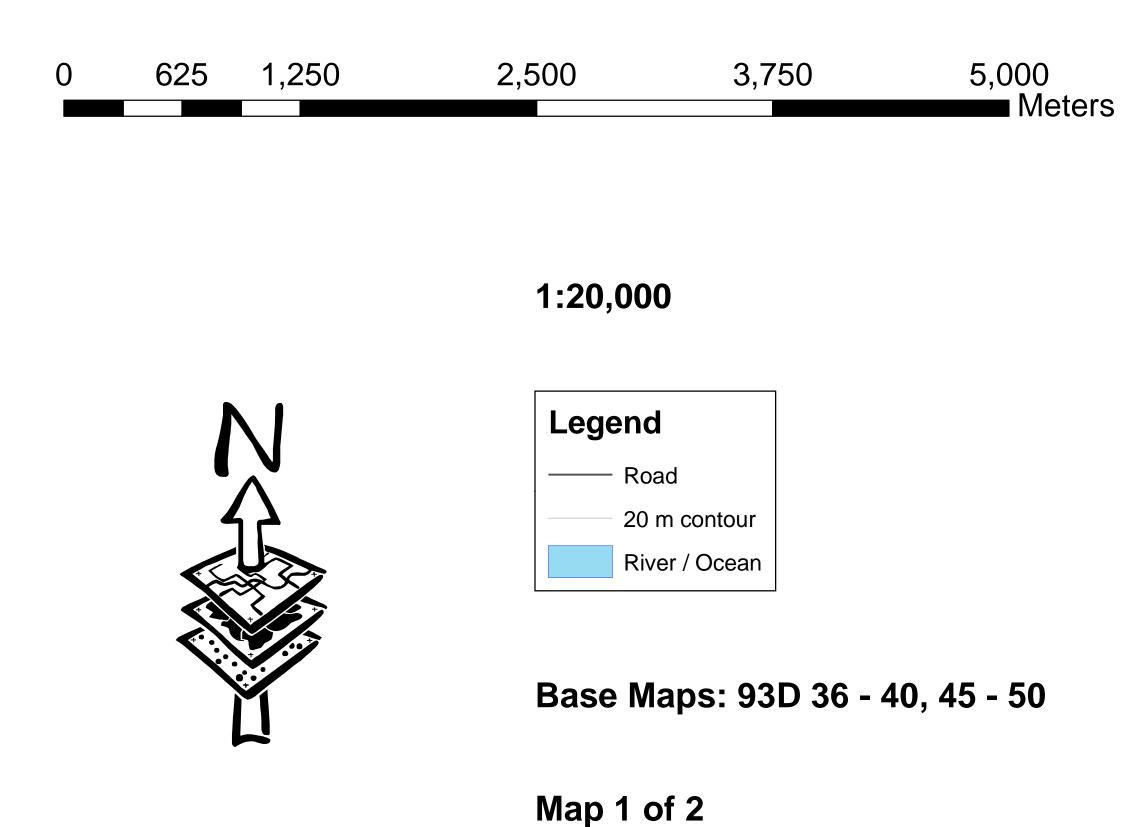
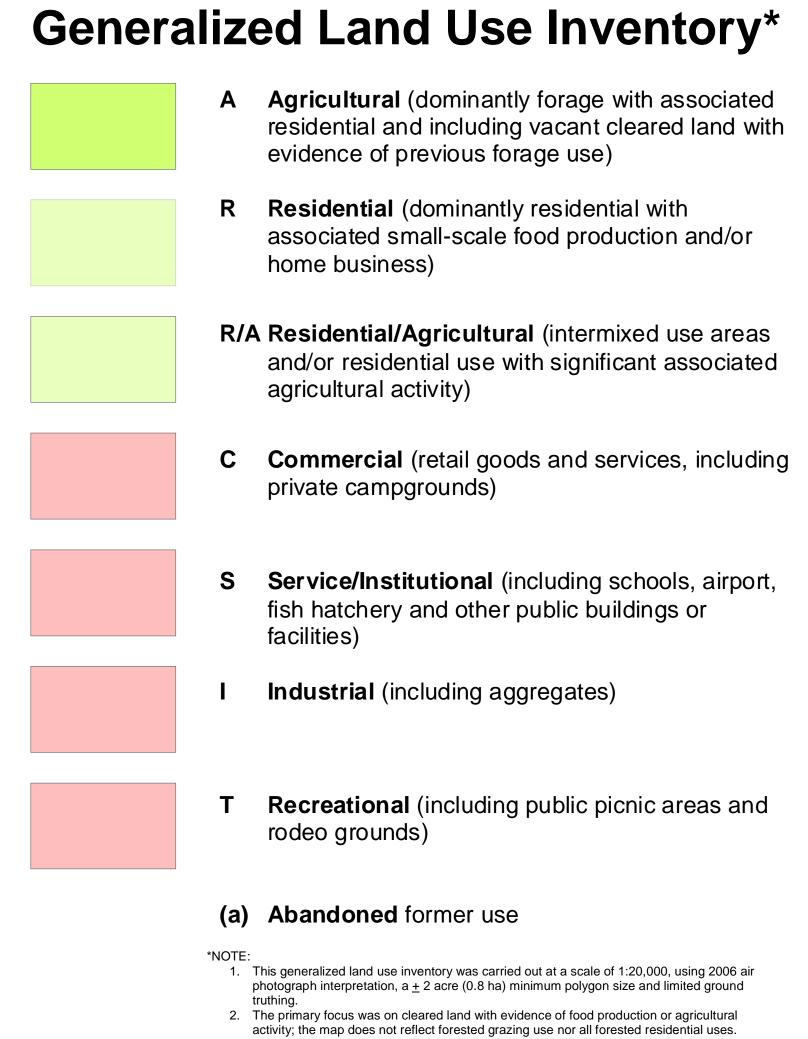
## Bella Coola Valley Agricultural Use Inventory

## A Project of the Bella Coola Valley Sustainable Agricultural Society







3. Given the scale of mapping and small-scale nature of most food production within the study area, this map should be used in conjunction with associated point data representative of food production and agricultural activity during the 2007 growing

## Representative Food Production 2007\*

HF32 GPS point ID symbol

**HF** (Household Food Production) – food production at a predominantly household scale of endeavour

(Extended Network Food Production) – a diversity of agricultural activities and/or food production sufficient for extended family or neighbourhood sharing with periodic surplus product available for sale

MA (Market-oriented Agriculture) – significant food production and/or agricultural activity on a scale intended to generate product for off-farm sale

- NOTE:

  1. This food production survey was carried out utilizing roadside observation methods (via vehicle over most of the study area; via foot in the more settled portions) and personal interviews wherever possible.
- interviews wherever possible.
   Sites recorded on the map are only intended to be representative of scale and scope of food production and do not include all sites documented in the survey.
   Given the limitations of point data surveys, this information should be used in conjunction with associated land use mapping, which identifies general areal extent of lands used for

agricultural/food production purposes in 2007.

Project Coordination:
Gary Runka, P.Ag., BCVSAS Foodshed
Subcommittee Chair

Representative Food Production Site Inventory by: DeLisa A Lewis, Ph. D. candidate, UBC

Joan Sawicki, Gary Runka and DeLisa Lewis

Funding provided by: Investment Agriculture Foundation

**Real Estate Foundation of BC** 

**Generalized Land Use Inventory by:** 

TRIM base maps permission of:
Central Coast Regional District,
member of Integrated Cadastral Information Society



Map created by : Hans Granander, RPF Frontier Resource Management Ltd. July, 2008